# City Plan 2041

# **Key Issues Consultation**

**Planning Policy, Projects and Heritage Team** 








# What is the City Plan?

A framework of planning policies that guide future development to 2041:

- Identifies the housing and commercial space requirements
- Supports high quality and well-designed places and buildings
- Encourages the conservation and enhancement of the city's environment,
   biodiversity and our important heritage assets
- Ensures necessary infrastructure supports new development
- Covers the whole city apart from those parts that fall within the South Downs
   National Park (South Downs Local Plan)
   Brighton & How City Council

What is changing?




#### **City Plan Part One**

Adopted 2016

Spatial Strategy and strategic site allocations and city-wide policies Needs to be updated to:

- ensure it reflects changing circumstances,
- the key aims of the new council plan
- looks forward to 2041






Adopted 2022

Suite of detailed development management policies and further site allocations. Up to date so:

- is not part of the review unless there are changes to national policy
- or exceptional changes to local priorities





# Key issues consultation

This is the first stage in producing the City Plan 2041:

- We have set out the key issues we think the City
   Plan should address
- We want your views on these and whether there are other issues we need to consider
- There will be future public engagement as we prepare the draft plan and before the Plan is formally submitted for examination

Autumn 2024 Key Issues consultation

Winter 2025/26
Draft Plan consultation

Spring/summer 2026

Proposed Submission Consultation

Winter 2026

Submission to government for examination

Autumn 2027 Adoption



# Key issues consultation topic areas



Spatial Strategy



Sustainability & Climate Change



Homes for everyone



Design & Placemaking



Culture & Tourism



Healthy City & Communities



Transport & Infrastructure



Thriving and diverse economy



Biodiversity & Green Infrastructure



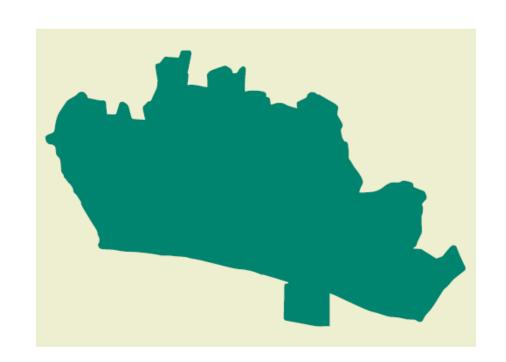
# Where should development go?

### **Currently:**

- Brownfield sites
- Mixed use, high density encouraged
- Taller building where appropriate
- 8 Development Areas on transport routes and identified regeneration opportunities

#### **Future:**

- Further opportunities in Development Areas
- Other suitable sites for significant development
- Potential for more homes in low density suburbs
- Tall building suitability





## **Homes for Everyone**

### **Determining a housing target**

- Plan for good quality and affordable homes
- Plan for new housing the city needs.

### Providing the right mix and type of homes

Deliver accessible and high-quality homes for all

#### **Affordable Homes**

- Maximise the number of affordable homes for rent
- Continue to seek affordable housing contributions from small sites
- Ask for a proportion of affordable homes as part of 'extra care' or assisted living





## Homes for Everyone

### **Housing to Rent**

Ensure purpose built housing to rent

- Includes a mix of housing type
- Contribute towards housing needs
- Provide high standard of living and facilities

### **Homes in Multiple Occupation**

Propose to retain current approach to limit concentrations

### **Accommodation Needs for Different Groups**

- Housing for older people and those with disabilities
- Student Accommodation
- Self-build and custom housebuilding
- Pitches for gypsies, travelers and travelling showpeople





# Sustainability and Climate Change

- Overheating and cooling
- Managing flood risk
- Low and zero carbon energy generation
- Retrofitting existing buildings
- Supporting a circular economy
- Reducing the carbon impact of new development
- Ensuring new buildings minimise energy use and carbon emissions
- Water efficiency in new developments





## A Diverse and Sustainable City Economy

#### **Offices**

- Ensure delivery new high quality office space
- Protect existing office space
- Encourage refurbishment of older offices

#### **Industrial Land**

- How to protect industrial land and premises
- Protect loss of smaller affordable, flexible workspaces
- Encourage refurbishment of existing
- Identify new sites to meet demand






# Design and Place Making

### Design policy to:

- Guide design of new buildings and spaces
- Raise standard of architecture and place-making
- Conserve and enhance heritage assets
- Conserve and enhance natural landscape
- Provide safe, inclusive environments
- Framework for design codes

#### We need to:

- Explore how and where we can increase density
- Explore gentle densification of lower density
- Consider areas that may be suitable for tall or very tall buildings





## **Culture and Tourism**

- Continue to protect cultural and leisure venues and spaces
- Encourage events and activities in different parts of the city
- Ensure the city remains attractive to artists and creative entrepreneurs
- Better support the night-time economy

#### **Hotels and Visitor Accommodation**

- Identify if we need sites for new hotels
- Consider how to manage short term lets

#### **Our Town and local centres**

- Assess all our centres and see whether their boundaries need changing
- Consider if any new space for retail or other town centre uses is needed





## **Healthy City and Communities**

### Improving health and reducing health inequalities

- Protecting open space and sports provision
- Promoting travel on foot or by bike
- Health Impact Assessments

### Food Systems and access to healthy food

- Provide more opportunities for food growing
- How can we support a sustainable local food system

### **Open Space and Sports Facilities**

- Consider when loss would be allowed
- Review our open space standards





## Biodiversity and the natural environment

### **Restoring and Increasing Biodiversity**

We are considering whether we should:

- set a higher target
- where to locate off site biodiversity net gain





### Improving the natural environment

We are considering whether we should

Set a target for the amount of green infrastructure required



## **Transport and Infrastructure**

### **Parking Standards**


Review parking standards for new development

### **Sustainable Transport Hubs**

- Neighbourhood hubs
- Edges of city, such as park and ride

### Infrastructure to support growth

What is needed and where in the city





### How to comment

- We have set out questions to help you tell us what you think
- We want to hear your views on the issues that most interest you

Consultation runs for 11 weeks from 4 November 2024 to 20 January 2025

We encourage you to use the online consultation portal, Your Voice:
 www.brighton-hove.gov.uk/city-plan-2041-key-issues



